Capitol Buildings Master Plan Activities Update



September 23, 2009
Capitol Buildings
Planning
Commission
Meeting

CBPC 09 23 09v



Agenda

- **✓** Statewide Inventory
 - GSD and NMDOT Discussions
 - Next Steps
- **✓** State Records Center and Archives Study
 - Status Update
- ✓ HHS Sites Supplemental Information
 - **► NMSD**
 - Zia Station (Pumice Plant Site)
 - NM599 / South 14 Area (NM599 RailRunner Station)

Statewide Inventory and SRCA Study Update



Statewide Inventory

✓ARC continues to investigate barriers and opportunities for implementation of a common asset management database

- Met with major players to discuss status of data and interfaces
 - GSD/PCD, BSD and RMD

Schedule additional discussions

- NMDOT (has occurred)
- DoIT management and staff (to be scheduled)
- DCA
- Homeland Security
- DMA
- OSE
- Expo NM

Issues

- Potential need for additional technical support for GSD agencies for data entry and report generation
- Potential interface with SHARE



State Records Center and Archives Study

- ✓ARC is working with SRCA staff to complete a Needs Assessment of Records Center and Archives facilities statewide, and will present findings to CBPC at a future CBPC meeting
 - Conducted one workshop with SRCA staff
 - Surveying various users to gain a better understanding of why they do or do not use the SRCA, and potential impact on records and archives demand

HHS Sites - Supplemental Information



NMSD Property

✓ NMSD requested that their land be removed from consideration as a potential location for the HHS





Zia Station (Pumice Plant)

√ Mixed-Use / Transit Oriented Design Concept

Approximately 21 acres total in three developable parcels

Live/work environment, near walking and bicycling trails, adjacent to a rail stop

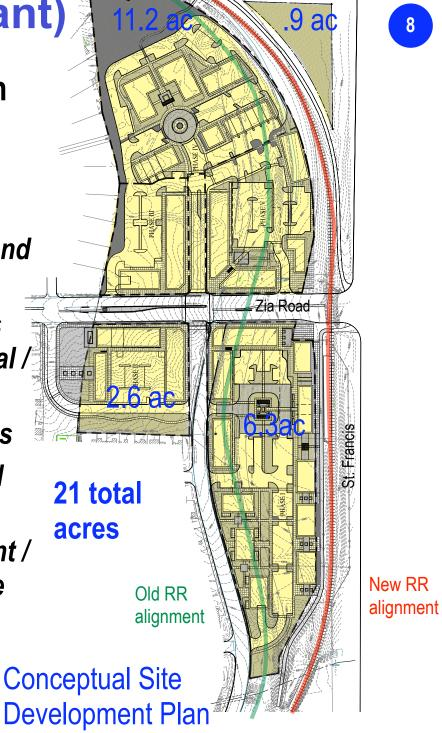
Mix of retail office and residential uses totaling over 600,000 sf (48% residential / 40% office / 12% retail)

Mostly small to medium sized buildings

1,600 parking spaces, about 800 would be below-grade

Includes a Rail Station with a restaurant / coffee shop at grade and offices above

Utilities are available





✓ Aerial View looking West from Zia and St. Francis

Zia Station (Pumice Plant)



√ Concept for Rail Station




Zia Station (Pumice Plant)

✓ Zoning / Land Use

- Land is vacant, within City of Santa Fe Jurisdiction, and will require the following:
 - General Plan Amendment (to designate all parcels for mixed-use)
 - Rezoning zone change to PUD (Planned Unit Development)
 - Master Plan / Preliminary Development Plan
 - Request for exclusion of Highway Corridor 2-story height limitation
- Assuming application by mid-November, anticipate City Council approval in February/March of 2010
- Potential start of construction by late summer 2010
- √ Traffic study in progress

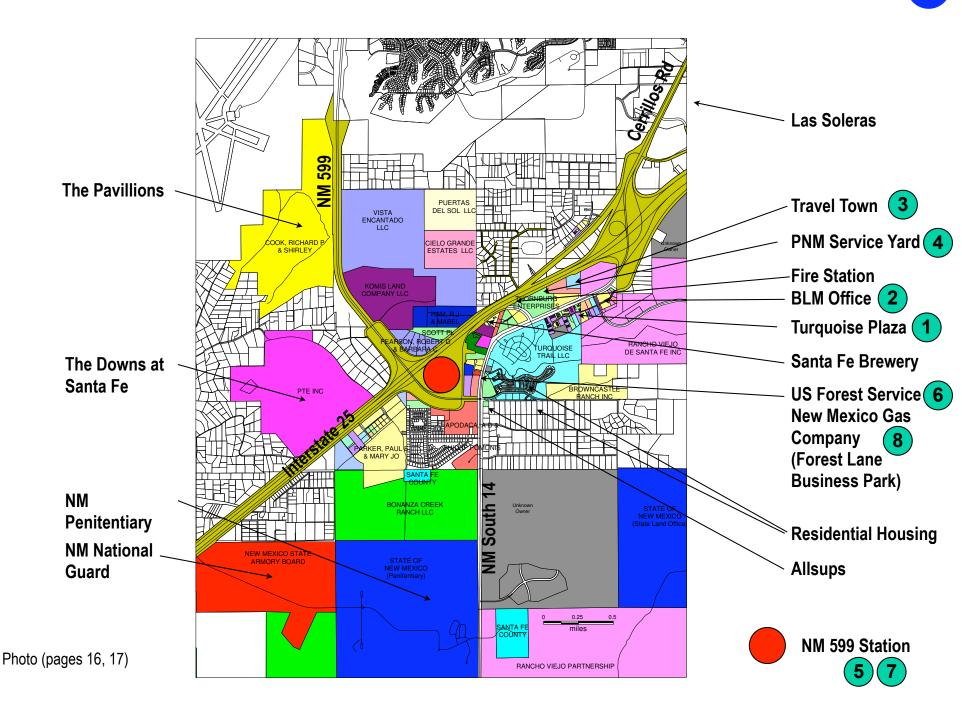


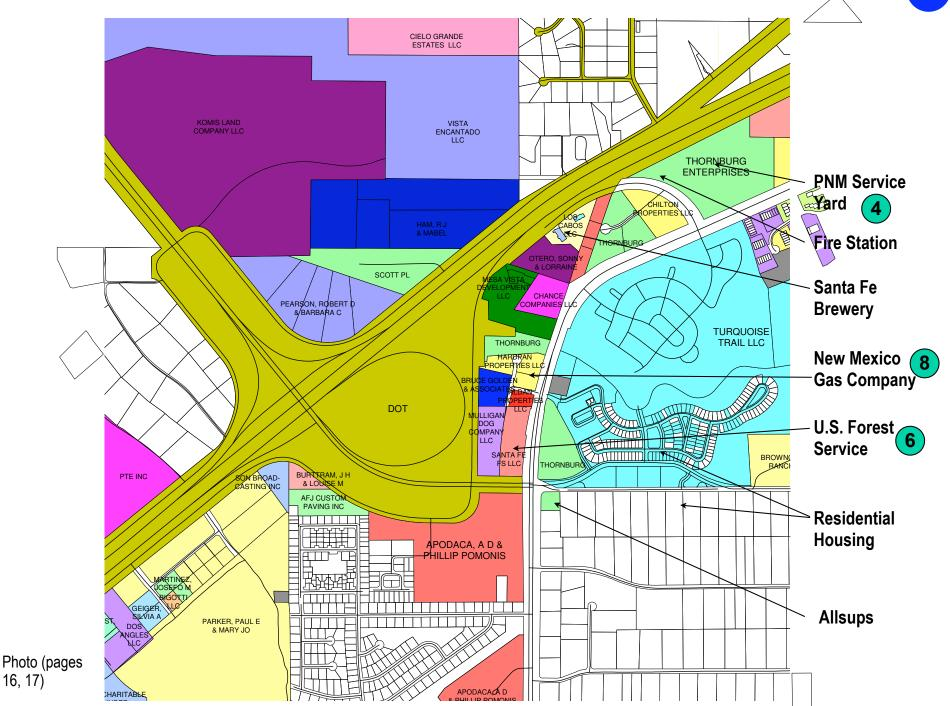


I-25 / SR 599

✓ Potential Developable NMDOT land at NM 599RailRunner Station









1 Typical Building in Turquoise Plaza Business Park Office/



Travel Town RV's



New Rancho BLM Offices at Viejo Business Park



PNM Service Yards



5 NM 599 RailRunner Station



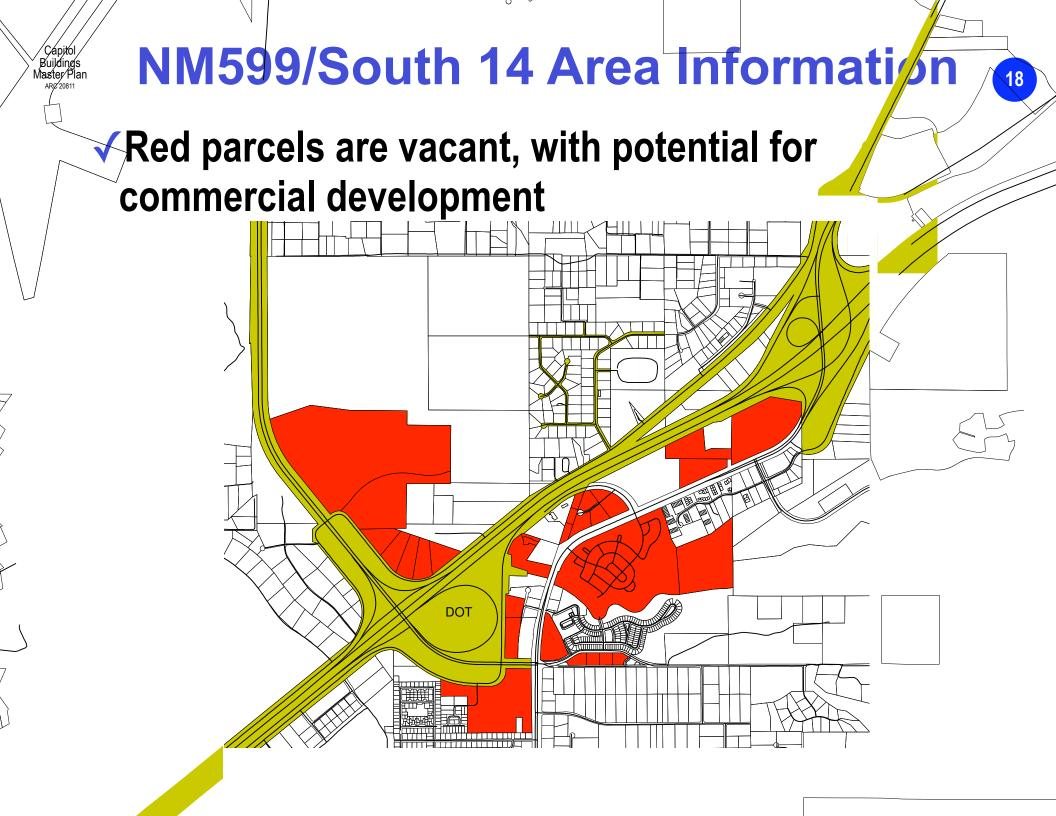
Parking Lot looking east



Santa Fe National Forest Headquarters



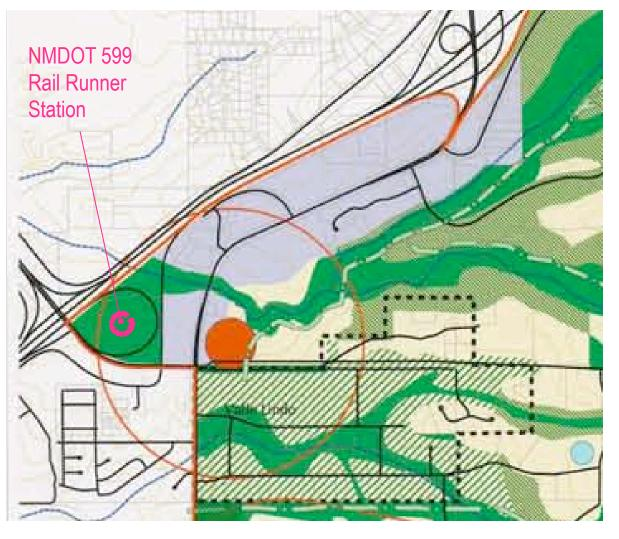
New Mexico Gas Company
Santa Fe Field Office





Land Use Zoning Map

- **√** Grey area indicates Employment Center Zone
- **✓** Green indicates Arroyo Corridors / Open Space
- √ Orange Dot indicates a New Community Center







✓ Planning and Zoning

- General area in Santa Fe County planning and zoning Jurisdiction
- NMDOT site and area south and west are within Santa Fe Community College District Plan boundary
 - Primary growth area within the County
 - NMDOT site near area designated as an Employment Center Zone Mixed use zone where large scale employers, anchor businesses and light industry can locate in support of New Community Centers
- County's Sustainable Land Use Plan (in progress) promotes mixed-use development, multi-modal transportation, and residential adjacent
- ► City/County Annexation Plan designates the entire I-25 and NM 599 right-of-way for future annexation, including the NM 599 site

The ARC - Dekker/Perich/Sabatini Association



Architectural Research Consultants, Incorporated



