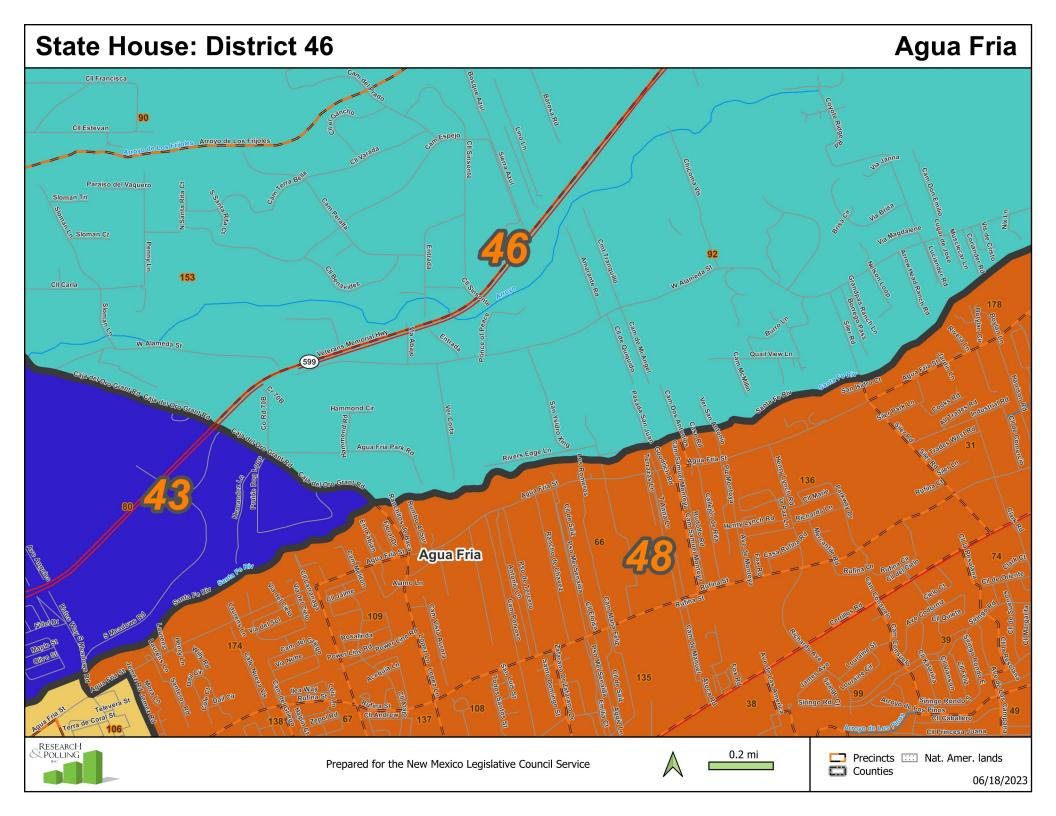
State House: District 46 Rio Chiquito Cordova 7 © Chilmayo 71 73 118 Quarteles 76 Santa Cruz La Puebla Sombrillo Santa Clara Pueblo 285 El Valle de Arroyo Seco Cundiyo Santa Clara Rio Arriba Pojoaque San Ildefonso Pueblo El Rancho Nambe Jaconita Pojoaque Nambe Pueblo San Ildefonso 40 502 San Ildefonso Cuyamungue 61 Nambe 285 Nambe 60 Pojoague White Rock Rio En Medio Chupadero Tesuque Pueblo Rancho Encantado Tesuque Tesuque Sandova Las Campanas 63 El Macho Cochid RESEARCH POLLING 3 mi Precincts Mat. Amer. Lands Prepared for the New Mexico Legislative Council Service **Counties** 06/26/2023



State House: District 46 Española CII Olivas Ohkay Owingeh Cll Valdez Baker St CII Ramon Espinosa 1515 Rd Cll Ranch Pr Rd N CII Angostura (291) am Tierra Archuieta Santa Clara Peak Rd Santa Clara Peak Old Hospital Rd N 84 Pippen Way Santa Fe m de Roberto ਨੂੰ Winesap Dr CII Roybal 61 CII del Rio CII Alamo Vis del Valle Don Eduardo (Mhp Santa Cruz Cook St Española HIII St 118 Santa Clara 84 106Sombrillo RESEARCH POLLING 0.5 mi Precincts ::: Nat. Amer. lands Prepared for the New Mexico Legislative Council Service

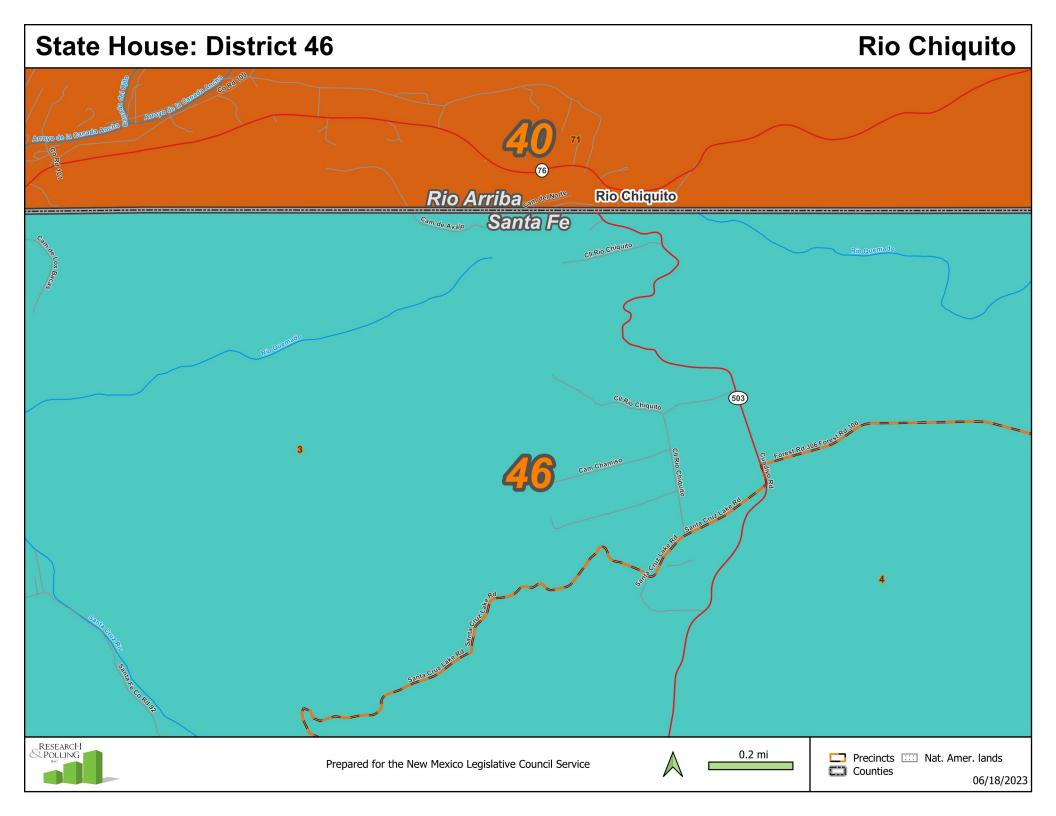
Counties

06/18/2023

State House: District 46 Las Campanas Estrada Maya 147 Headquarters Trl Old Buckman Rd Goodnight Trl W Brahma Ln Pso del Piasano Goodnight Trl E Las Campanas Dr $Wildhors_{e}$ Mustang Mesa Pso del Oso 82 Los Pra Lilac Cir Las Campanas Dandelion Cir Pso Aragon Pso de Estrellas Bosque Azu/ RESEARCH POLLING 0.5 mi Precincts ::: Nat. Amer. lands Prepared for the New Mexico Legislative Council Service

Counties

06/18/2023

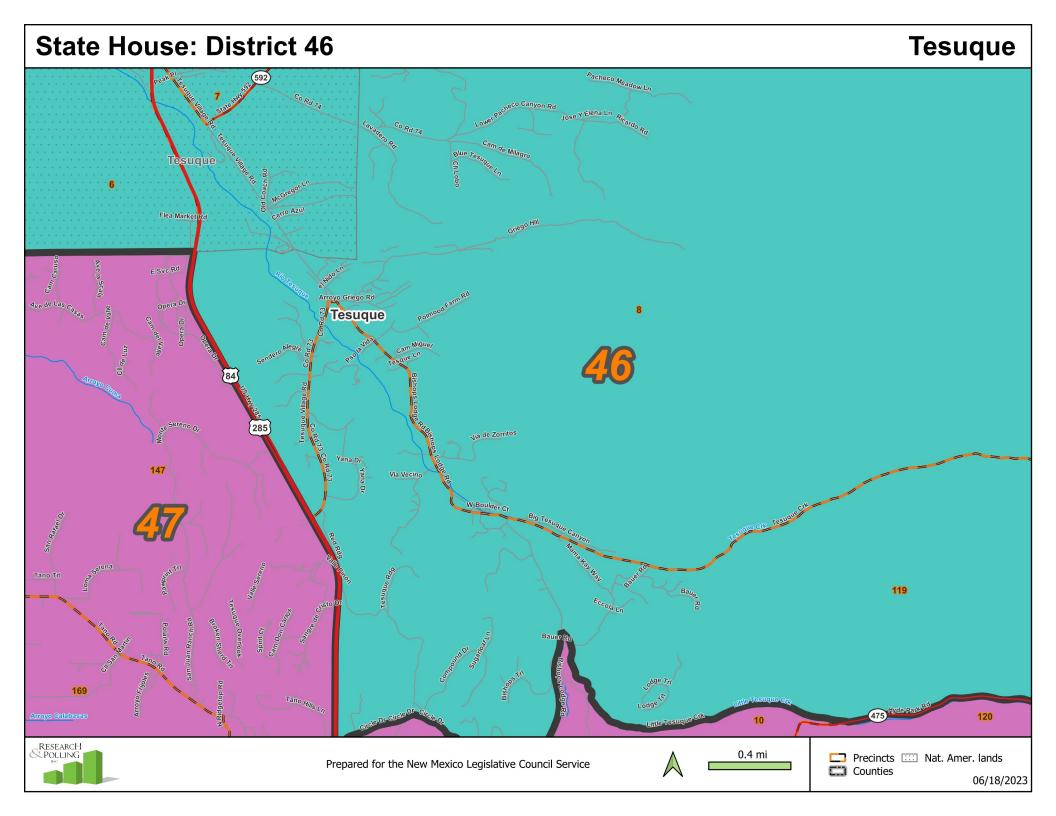


State House: District 46 Santa Fe East CII San Marti Agua Fria 163 M J Tapia Dr RESEARCH LPOLLING 0.8 mi Precincts ::: Nat. Amer. lands Prepared for the New Mexico Legislative Council Service **Counties**

06/18/2023

State House: District 46 Santa Fe West Pso de Estrellas Casa del Rio W Alameda St Agua Fria Rock Castle Ln Tres Pinos Ln Arroyo Hond DW 166 112 Cam Charro RESEARCH LPOLLING

Prepared for the New Mexico Legislative Council Service



		I	Adult Non-Hispanic				
County / Precinct	Total Population	Adult Hispanic	White	Native American	Black	Asian	Other
SF 1	964	59.5%	34.9%	2.1%	0.0%	1.7%	1.8%
SF 2	474	72.1%	22.2%	2.1%	0.5%	0.3%	2.9%
SF 3	751	78.6%	19.7%	0.2%	0.3%	0.0%	1.3%
SF 4	167	71.2%	27.3%	0.7%	0.0%	0.0%	0.7%
SF 5	1,329	67.4%	25.9%	3.2%	0.0%	0.7%	2.8%
SF 6	436	3.6%	1.3%	92.7%	0.0%	0.0%	2.3%
SF 7	1,200	52.9%	36.8%	5.1%	0.2%	1.2%	3.8%
SF 8	891	22.2%	70.5%	2.2%	0.5%	0.8%	3.9%
SF 11	660	30.1%	65.0%	0.7%	0.3%	1.2%	2.7%
SF 20	637	26.8%	65.3%	0.0%	0.0%	2.4%	5.5%
SF 22	695	26.2%	67.6%	1.3%	0.2%	0.8%	4.1%
SF 23	1,189	53.6%	32.8%	10.7%	0.5%	0.6%	1.8%
SF 24	504	47.4%	44.5%	0.9%	2.3%	1.1%	3.8%
SF 25	981	44.5%	46.9%	1.7%	2.3%	1.5%	3.2%
SF 26	640	36.5%	54.0%	2.4%	1.4%	0.5%	5.3%
SF 27	672	29.2%	62.6%	2.0%	1.3%	1.6%	3.3%
SF 33	390	47.0%	46.5%	1.1%	0.8%	0.6%	4.0%
SF 40	690	12.7%	9.0%	76.2%	0.4%	0.8%	0.8%
SF 59	1,660	64.8%	29.5%	3.0%	0.2%	0.2%	2.3%
SF 60	662	70.3%	21.4%	4.2%	0.0%	1.0%	3.1%
SF 61	1,275	64.4%	19.7%	11.7%	0.8%	0.8%	2.6%
SF 79	1,673	82.9%	13.3%	1.9%	0.7%	0.7%	0.5%
SF 82	737	4.7%	91.2%	0.3%	0.0%	1.1%	2.6%
SF 87	656	39.3%	7.7%	48.0%	0.2%	0.0%	4.9%
SF 90	685	22.0%	73.7%	0.6%	0.5%	1.8%	1.4%
SF 92	1,326	47.2%	47.0%	1.9%	0.1%	1.1%	2.7%
SF 118	1,136	80.3%	16.8%	0.8%	0.8%	0.0%	1.4%
SF 119	489	21.1%	72.4%	1.8%	0.0%	1.1%	3.6%
SF 121	617	40.6%	54.2%	1.7%	0.7%	0.7%	2.1%
SF 122	480	32.5%	58.4%	1.1%	0.7%	2.3%	5.0%
SF 128	898	64.5%	22.1%	9.0%	0.8%	0.4%	3.1%
SF 130	720	26.3%	65.0%	2.4%	1.3%	0.9%	4.0%
SF 146	692	7.7%	86.2%	0.9%	0.6%	2.3%	2.4%
SF 152	534	16.8%	78.1%	1.2%	1.4%	0.6%	1.9%
SF 153	952	21.2%	71.1%	1.4%	0.6%	2.4%	3.4%

			Adult Non-Hispanic					
County / Precinct	Total Population	Adult Hispanic	White	Native American	Black	Asian	Other	
SF 155	380	32.4%	62.5%	0.0%	0.3%	0.9%	3.8%	
SF 159	619	44.4%	50.0%	0.2%	0.4%	1.4%	3.6%	
SF 160	896	37.4%	53.5%	0.9%	0.9%	1.5%	5.9%	
SF 177	454	10.6%	82.9%	0.2%	1.6%	1.2%	3.5%	
District Total	30,811	44.6%	45.0%	6.0%	0.6%	1.0%	2.9%	