Indian Affairs Committee

August 9, 2023 University of New Mexico, Gallup

- Susan Gordon, Multicultural Alliance for a Safe Environment
- **Teracita Keyanna, Red Water Pond Road Community Association**
 - Jonathan Perry, Eastern Navajo Diné Against Uranium Mining

Goals of presentation

- **Chapter House**
- What is an Engineering Evaluation and Cost Analysis
- Transportation Options
- Red Water Pond Road Perspective
- Eastern Navajo Diné Against Uranium Mining Perspective

**Slides were taken from the US EPA Presentation on August 6, 2023.


Report back from the US EPA meeting held on August 6 at the Thoreau



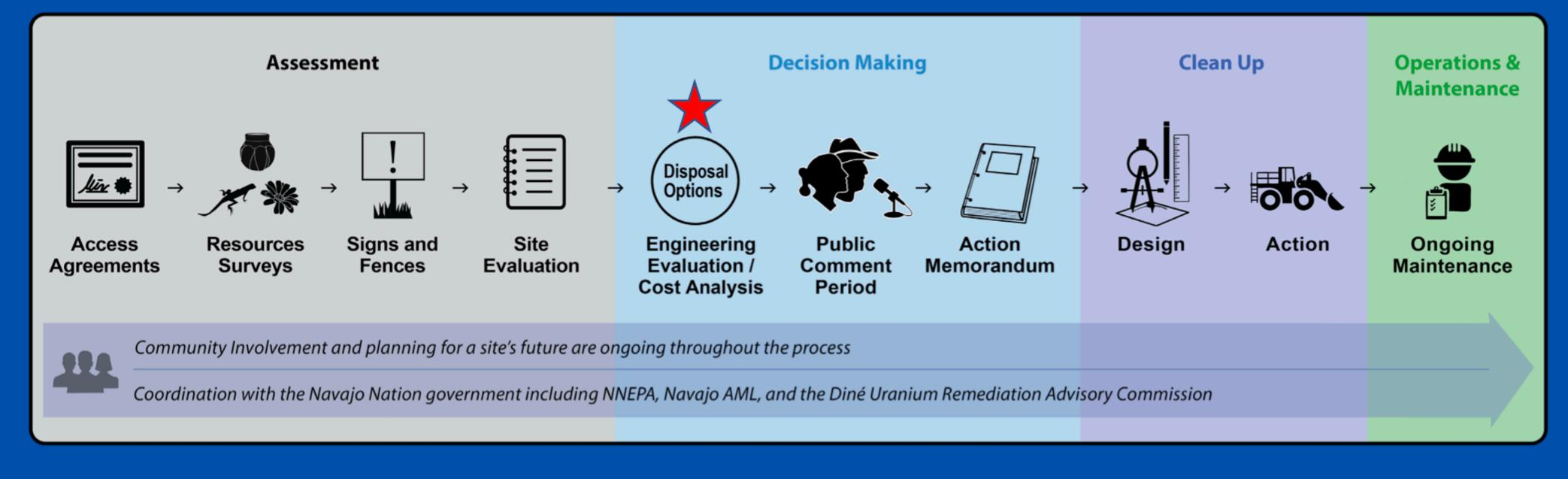
Quivera Mine Waste in Red Water Pond Road Community

Site Background

- Quivira was mined between
 1972 1986 by Kerr-McGee
- Large underground mine 1,500 to 1,800 below ground
- Wet Mine Access to ore and mining required pumping out water ~57 billion gallons
- Produced approx. 4.6 million pounds of uranium ore (3rd largest mine on Navajo)



Superfund Process on the Navajo Nation

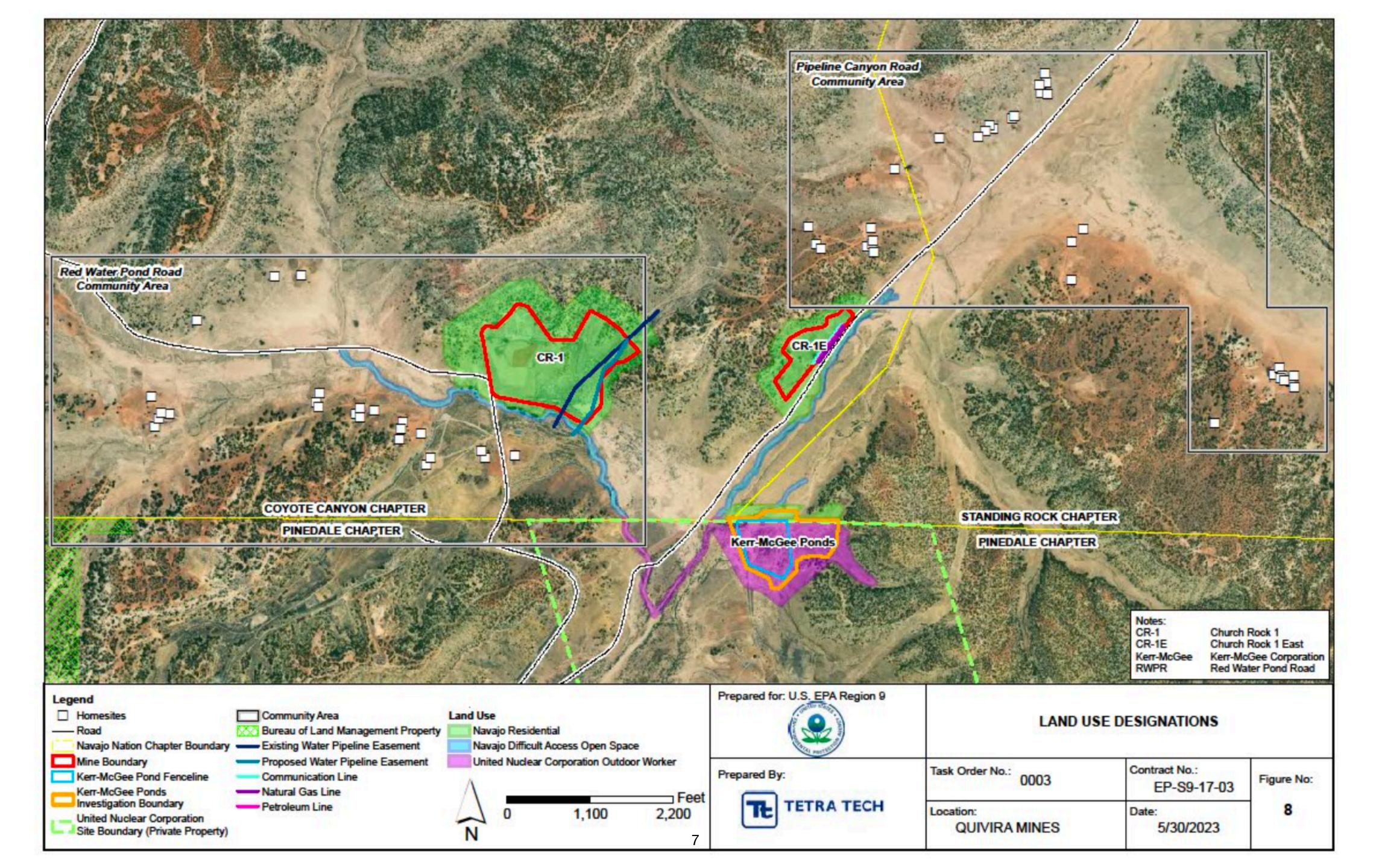


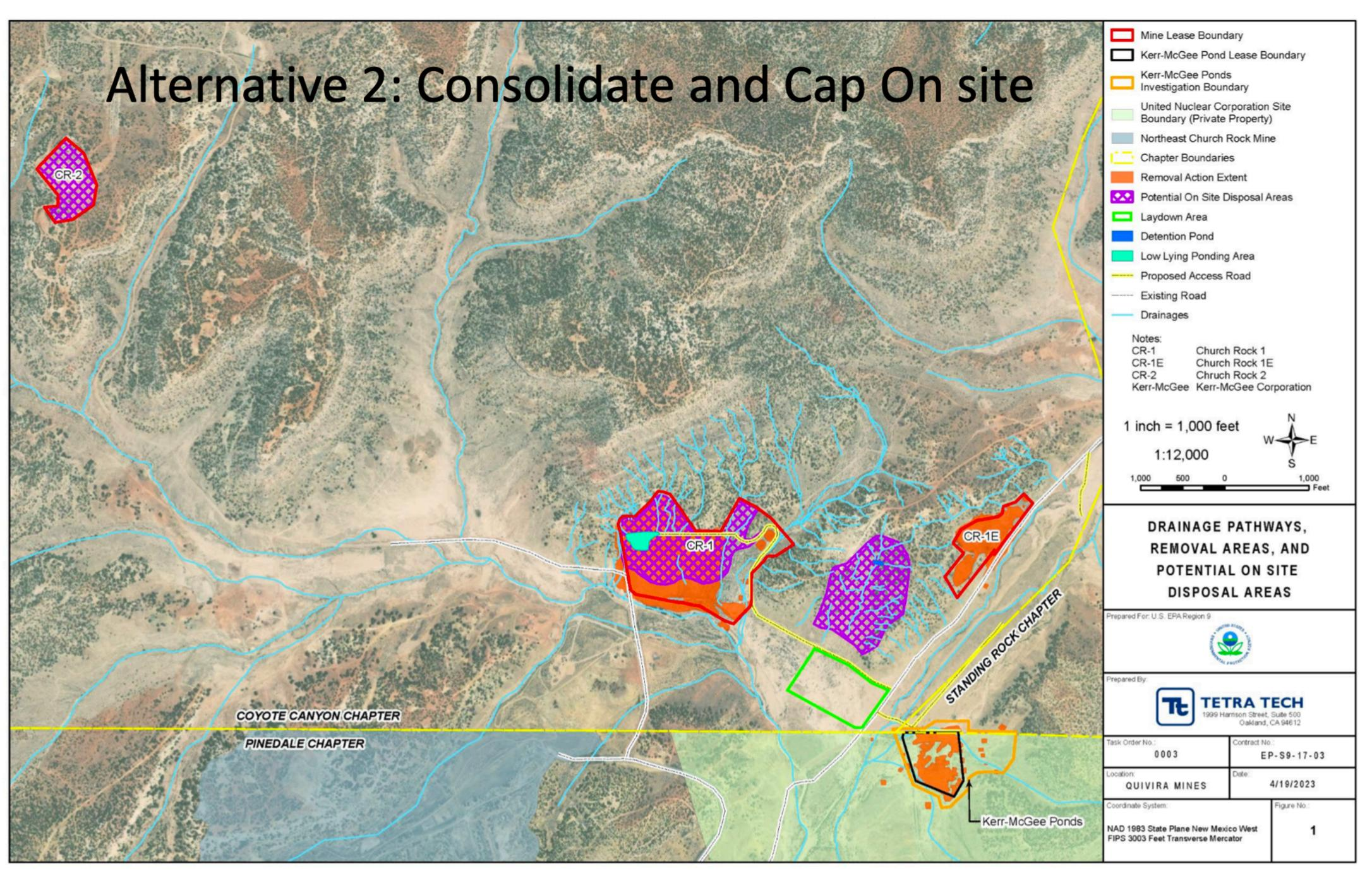
Engineering Evaluation/Cost Analysis

Clean Up Alternatives in EE/CA

- Alt 1: No Action
- Alt 2: Consolidate and Cap All Waste On Site Under ET Cover
 - Isolated Box Canyon within Mine Lease Area
 - Recontoured at CR-1
 - Isolated CR-2 Site On Top of Mesa
- Facilitv¹
- ¹ Clean Harbors in Deer Trail, CO

• Alt 3: Dispose of All Mine Waste Off Site at Red Rock Disposal Facility Alt 4: Dispose of All Mine Waste Off Site at a RCRA- or LLRW Licensed

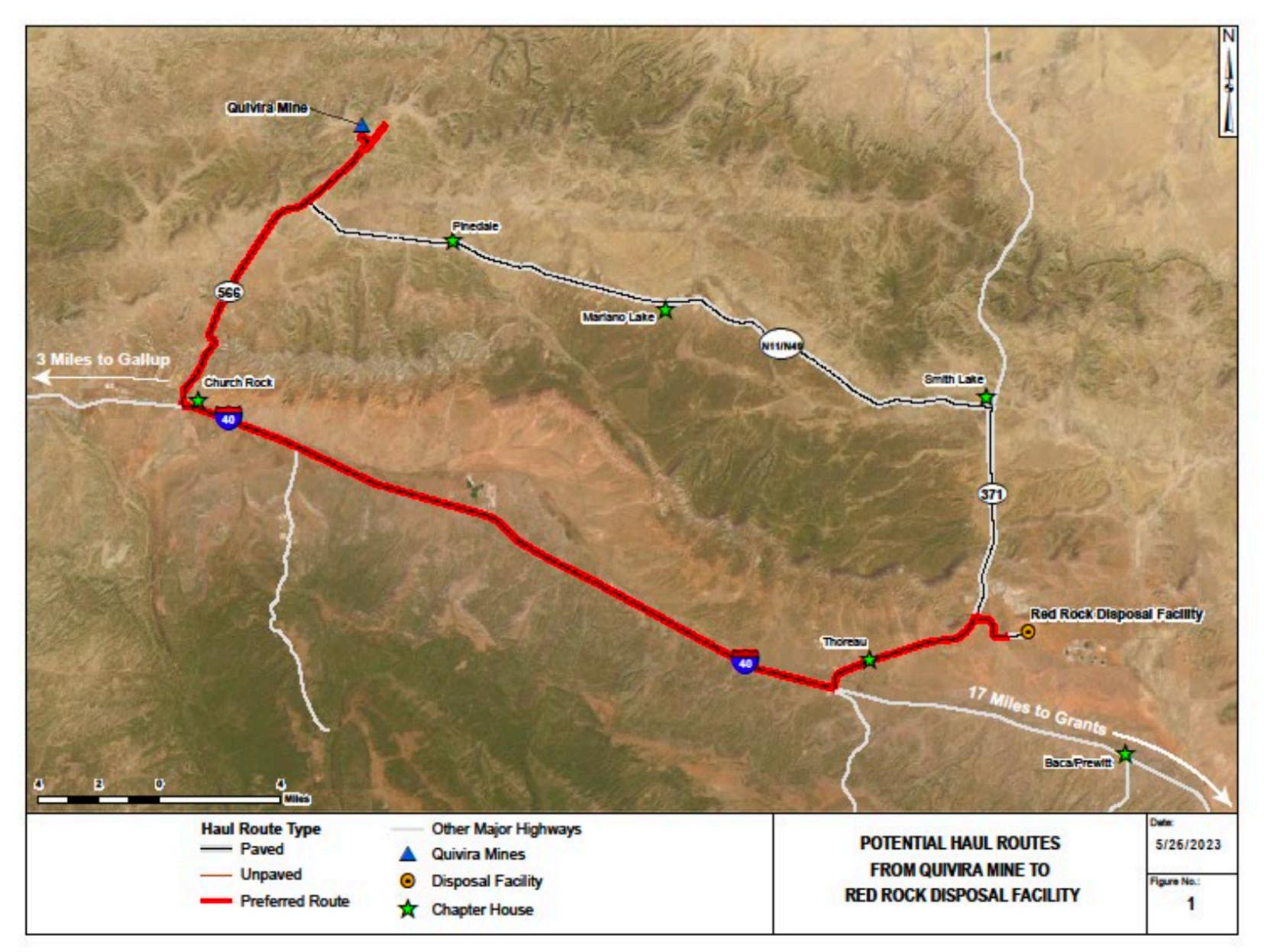




Alternative 3: Disposal at Red Rock Landfill

- Solid waste (Subtitle D) regional landfill in Thoreau, New Mexico (Cibola and McKinley Counties)
- Operated and owned by Northwest New Mexico Regional Solid Waste Authority (7 politically appointed board members: Gallup (2), Grants (2), Thoreau, Cibola, and McKinley)
- Covers approximately 640 acres, but only half is Subtitle D
- Approximately 65 employees (mostly Navajo)
- Estimated to have capacity for up to 57 years





Alternative 3: Possible Haul Route to Red Rock Facility

Tom Benally on what is now Quivira Mine site

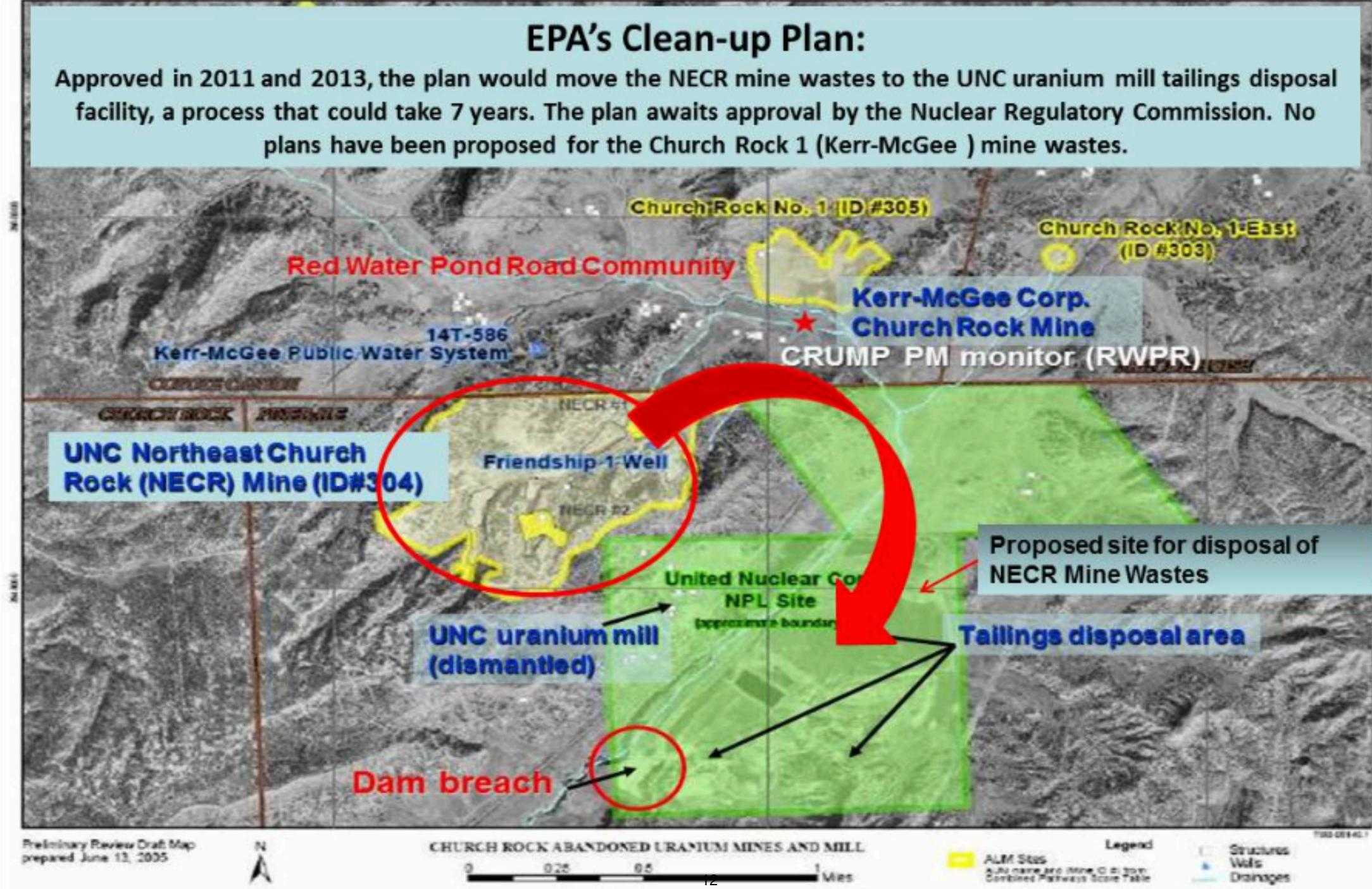






Red Water Pond Road Community

July 16, 1979 The largest radioactive accident in US.history







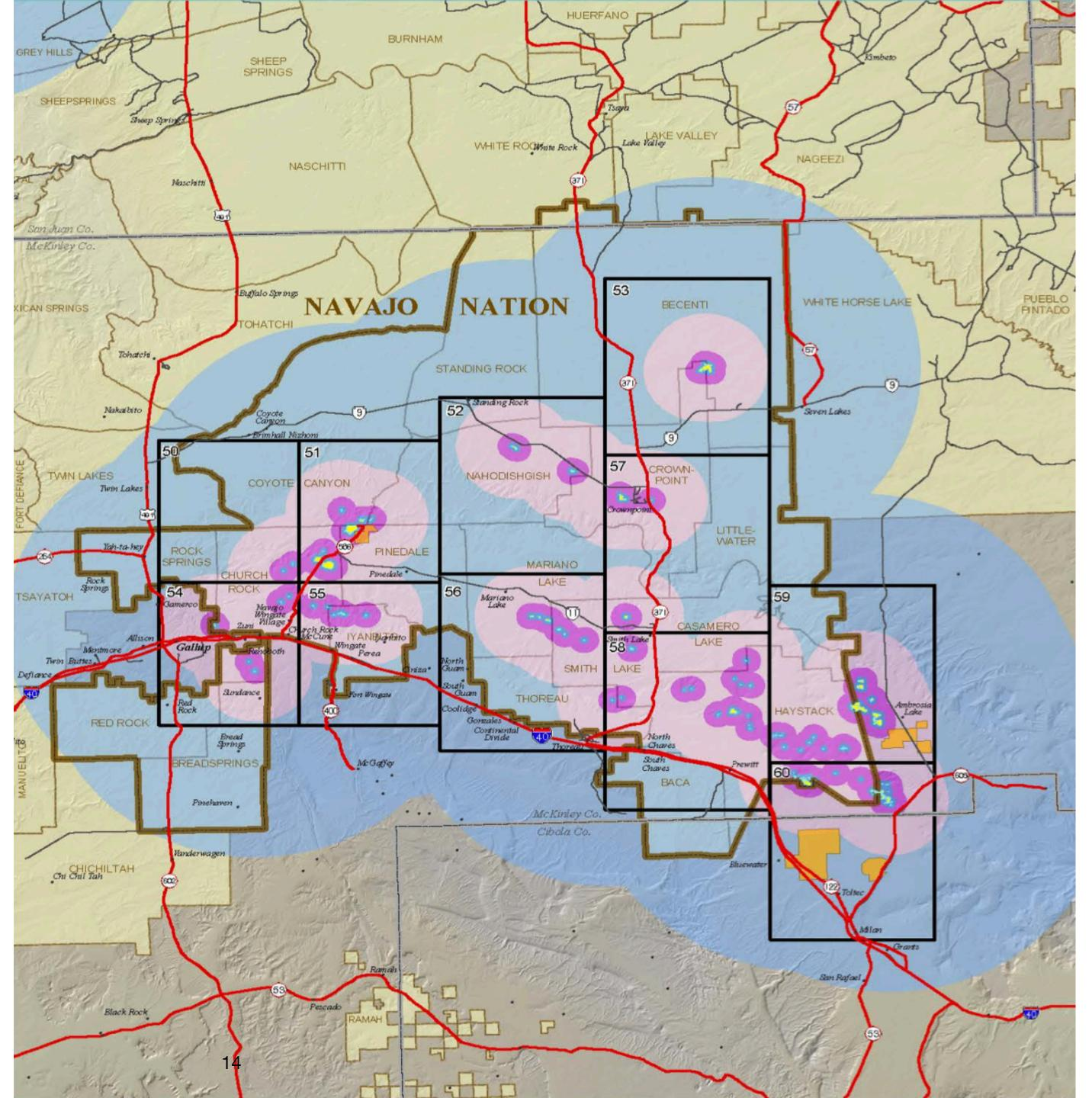






ABANDONED URANIUM MINES

EASTERN AUM REGION COMBINED PATHWAYS MAP
















Inter-American Commission on Human Rights Promotional visit to Church Rock Chapter House and Crownpoint Chapter House on Navajo Nation Promotional visit was organized by local nongovernmental organizations

- * Eastern Navajo Diné Against Uranium Mining
- * Red Water Pond Road Community Association
- * New Mexico Environmental Law Center
- * Southwest Research and Information Center
- * Multicultural Alliance for a Safe Environment









Susan Gordon

Multicultural Alliance for a Safe Environment

sgordon@swuraniumimpacts.org

Red Water Pond Road Community Association

terrykeyanna@yahoo.com

AUA AUA Faster Sainst Uranium Mining lo eii be' iina at

Teracita Keyanna

www.swuraniumimpacts.org

Jonathan Perry

Eastern Navajo Diné **Against Uranium Mining**

jonjperry@yahoo.com